

Dániel Takács GEBELEIN I THE SPEOS

GEBELEIN I THE SPEOS

DEPARTMENT OF EGYPTOLOGY – FACULTY OF ORIENTAL STUDIES and POLISH CENTRE OF MEDITERRANEAN ARCHAEOLOGY UNIVERSITY OF WARSAW

Dániel Takács

GEBELEIN I THE SPEOS

WARSAW 2020

Editor: K.O. Kuraszkiewicz *Cover photo*: D. Takács

Reviewers:

Dr hab. Mirosław Barwik (Institute of Archaeology, University of Warsaw) Dr hab. Anna Wodzińska (Institute of Archaeology, University of Warsaw)

The hieroglyphic texts have been set using JSesh software (Rosmorduc, Serge. (2014). JSesh Documentation. [online] Available at: http://jseshdoc.qenherkhopeshef.org) [Accessed 12 Jun. 2014].

The publication has been subsidised by the Faculty of Oriental Studies, University of Warsaw

© Zakład Egiptologii, Wydział Orientalistyczny, Uniwersytet Warszawski, Warszawa 2020

ISBN: 978-83-947612-1-9 Warszawa 2020 Nakład 100 egz. druk: Mazowieckie Centrum Poligrafii, ul. Lisi Jar 29, 05-270 Marki

List of plates and images on plates

(All photos and images were made by D. Takács unless noted otherwise).

Plate 1. Maps of Gebelein and the area of the speos

1.1. Schematized map of the Gebelein area (J. M. Chyla).

Satellite image of the north part of the East Hill (source: Aster 2013, resolution 0.5 cm, 4 bands, UTM 34N, edited by J. M. Chyla).

Plate 2. Ground plans of the speos

2.1. Photogrammetric ground plan of the speos (P. Witkowski).

2.2. Ground plan of the speos showing the grid system and the outlines of intrusions

(J. M. Chyla).

Plate 3. Entrance area of the speos

3.1. View of the speos entrance from south.

3.2. Speos entrance, above rock shelf inscriptions documented by the members of the Polish mission.

3.3. Frontal view of the speos entrance.

Plate 4. Room 1 and Passage

- 4.1. Entrance to Room 2 (V. Oeters).
- 4.2. Passage between Room 1 and 2 (V. Oeters).
- 4.3. South end of Room 1 (V. Oeters).
- 4.4. North end of Room 1 (V. Oeters).

Plate 5. Room 2, view towards East

- 5.1. Everyday works in the speos.
- 5.2. Passage and rock-cut shelves in front of niches in Room 2 (V. Oeters).

Plates 6-7. Room 2, west wall and main niche

- 6.1. Room 2, west wall and main niche.
- 6.2. Room 2, west wall in 1993 (François Maresquier).
- 7.1. Room 2, main niche, chapel facade.
- 7.2. Room 2, main niche, fragments of a rock-cut statue.
- 7.3. Room 2, main niche, south side.
- 7.4. Room 2, main niche, north side.

Plates 8-11. Room 2, decoration on south wall

8.1. Line drawing of the south wall of Room 2.

- 8.2. Photogrammetric image of the south wall of Room 2 (P. Witkowski).
- 9.1. South wall decoration.
- 10.1. Decoration of south wall showing groups described in chapter 3.
- 11.1. Possible location of royal figure in the decoration of the south wall.

Plates 12-13. Room 2, decoration on north wall

- 12.1. Line drawing of the north wall of Room 2.
- 12.2. Photogrammetric image of the north wall of Room 2 (P. Witkowski).
- 13.1. North wall decoration.

Plates 14-15. Room 2, decoration on the west wall

- 14.1. Line drawing of the west wall of Room 2.
- 14.2. Photogrammetric image of the west wall of Room 2 (P. Witkowski).
- 15.1. West wall decoration.

Plate 16. Hieroglyphic texts of the speos

Plates 17-25. Room 2, photographic documentation of details

17.1. General view of west end of the south wall.

- 17.2. Erased cartouches on south wall.
- 18.1. Surface showing marks of erasure in front of the face of Hathor on south wall.
- 18.2. Part of Hathor's speech showing the Sg.2 feminine pronoun on south wall.
- 19.1. Destruction of Amun's name and erased cartouche on south wall.
- 19.2. Royal names and the damaged epithet mr(y).t=f on south wall.
- 20.1. General view of west wall, left panel.
- 20.2. Details of hieroglyphs on west wall.
- 21.1. General view of west end of north wall.
- 21.2. Visible traces of a slanted crown on north wall.
- 21.3. Part of divine speech on north wall.
- 22.1. Inscription showing name of Hathor on north wall.
- 22.2. Detail of inscription on north wall.
- 22.3. Destroyed name of Amun on north wall.
- 23.1. Plaster fill of natural crack in north wall.
- 23.2. Layers of plaster on ceiling on the east end.
- 24.1. Yellow coloured plaster on north wall.
- 24.2. Surface of south wall.
- 24.3. Sooth and wasp nests on ceiling.
- 25.1. Floor of passage. (V. Oeters)
- 25.2. Profile of rubble with visible piece of plaster at its bottom. (V. Oeters)
- 25.3. Modern intrusion in front of main niche. (V. Oeters)

Plates 26-28. Ground plans of monuments

- 26.1. Temple of Mentuhotep II in Deir el Bahari (after ARNOLD 1979, pl. 39).
- 26.2. Serabit el-Khadim (after VALBELLE AND BONNET 1996, p. 100, plan 3).
- 26.3 Speos of Gebelein.
- 26.4. Sanctuary of Amun, temple of Hatshepsut in Deir el-Bahari (after PM II, pl. xxxvi).
- 26.5. Chapel of Anubis, temple of Hatshepsut in Deir el-Bahari (after PM II, pl. xxxvi).
- 26.6. Chapel of Hathor, temple of Hatshepsut in Deir el-Bahari (after PM II, pl. xxxvi).
- 26.7. Wadi Batn el-Baqara, small chapel (after FAKHRY 1939, p. 710).

- 26.8. Speos Artemidos (after CHAPPAZ 2014, p. 158).
- 26.9. Great speos of Gebel Silsile (based on THIEM 2000).
- 27.1. Chapel of Hathor, temple of Thotmes III in Deir el-Bahari (after LIPIŃSKA 1977, p. 44).
- 27.2. Ellasiya (after ALY, EL-ACHIERY AND DEWACHTER, 1968, pl. 2).
- 27.3. Gebel Docha (after DAVIES 2004, p. 90.
- 27.4. Akhmim (after PM V, p. 2).
- 27.5. Gebel es-Shems (after PM VII, p. 120).
- 27.6. Abu Ouda (after PM VII, p. 120).
- 28.1. Wadi Abbad (after PM VII, p. 322).
- 28.2. Derr (after PM VII, p. 74).
- 28.3. Wadi es-Sebua (after PM VII, p. 56).
- 28.4. Garf Hussein (after PM VII, p. 32).
- 28.5. Abu Simbel (after PM VII, p. 96).
- 28.6. Abu Simbel small temple (after PM VII, p. 112).
- 28.7. Beit el-Wali (after PM VII, p. 22).
- 28.8. Es-Siririya (after PM IV, p. 119).

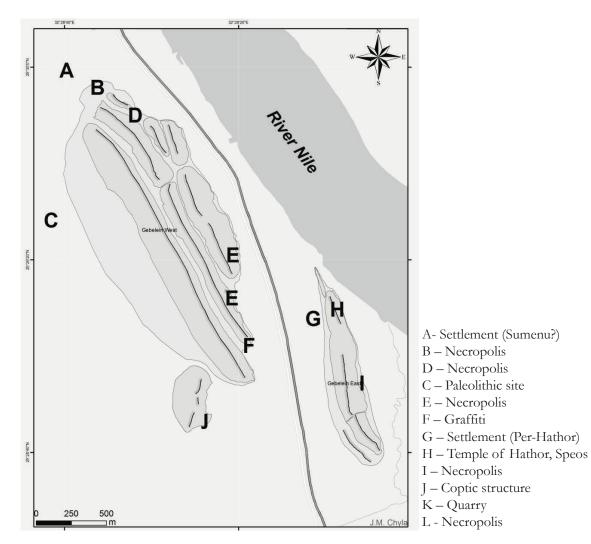
Plates 29-33. Examples of Type C list and natrons

- 29.1. Type C list in the Opening of Mouth Ritual in the tomb of Rekhmire, TT 100 (after DAVIES 1943, pl. 101).
- 29.2. Type C list and offering scene in the tomb of Puiemre, TT 39 (after DAVIES 1923, pl. 58).
- 30.1. bd sign in tomb chapel D of Meir 1. (after BLACKMAN 1924, pl. 12).
- 30.2. bd sign in tomb chapel D of Meir 2. (after BLACKMAN 1924, pl. 15).
- 31.1. bd sign in the mastaba of Merefnebef 1.(after MYŚLIWIEC ET AL. 2004, pl. 13).
- 31.2. bd sign in the mastaba of Merefnebef 2.(after ibid pl. 23).
- 32.1. bd sign on stela HTBM III, pl.11 (edited by D. Takács).
- 32.2. bd sign on stela HTBM III, pl.36 (edited by D. Takács).
- 32.3. bd sign on stela HTBM III, pl.37 (edited by D. Takács).
- 32.4. Scene from the tomb of Djehutyhotep in Bersheh (after NEWBERRY 1895, pl. 10).
- 33.1. Natrons in an offering scene (after PETRIE 1891, pl. 11/2).
- 33.2. Natrons in an offering scene on sidewalls of the statue recess in the tomb of Ukhhotep in Meir (after BLACKMAN 1953, pl. 15 and 17).

Plate 34. Study of sunlight access into the speos

- 34.1. Photo showing the access of sunlight on the north-western corner of Room 1.
- 34.2. 3D Model of speos showing the access of sunlight on the north-western corner of Room 1.
- 34.3. 3D model of speos showing access of sunlight into Room 2.
- 34.4. Photo of valley on the other side of the Nile opposite the speos.

PLATES



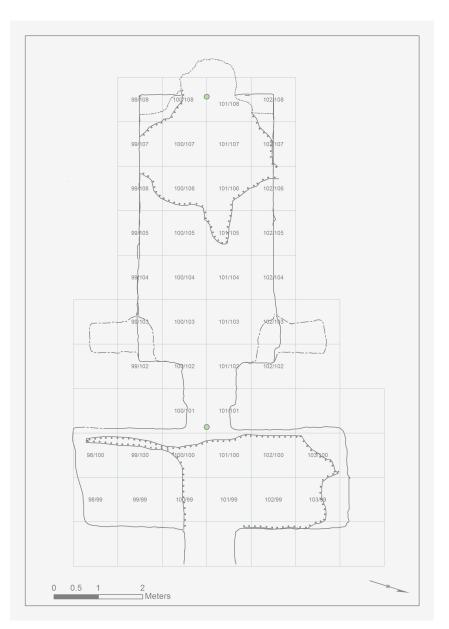


2. Satellite image of the East Hill with the speos indicated.

1. Schematized map of the Gebelein area.



1. Photogrammetric ground plan of the speos.




2. Ground plan of the speos showing the grid system and the outlines of intrusions.

PLATE 2



1. View of the speos entrance from south.



2. Speos entrance, above rock shelf inscriptions documented by the members of the Polish mission.



3. Frontal view of the speos entrance.



1. Entrance to Room 2.




2. Passage between Room 1 and 2.



3. South end of Room 1.



4. North end of Room 1.



1. Everyday works in the speos.




2. Passage and rock-cut shelves in front of niches in Room 2.



1. Room 2, west wall and main niche.



2. Room 2, west wall in 1993.



1. Room 2, main niche, chapel facade.



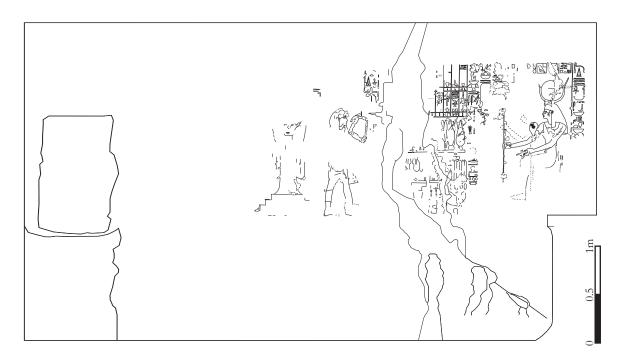
2. Room 2, main niche, fragments of a rock-cut statue.



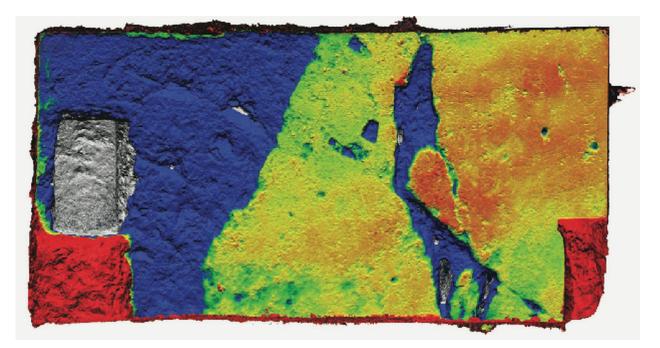
3. Room 2, main niche, south side.



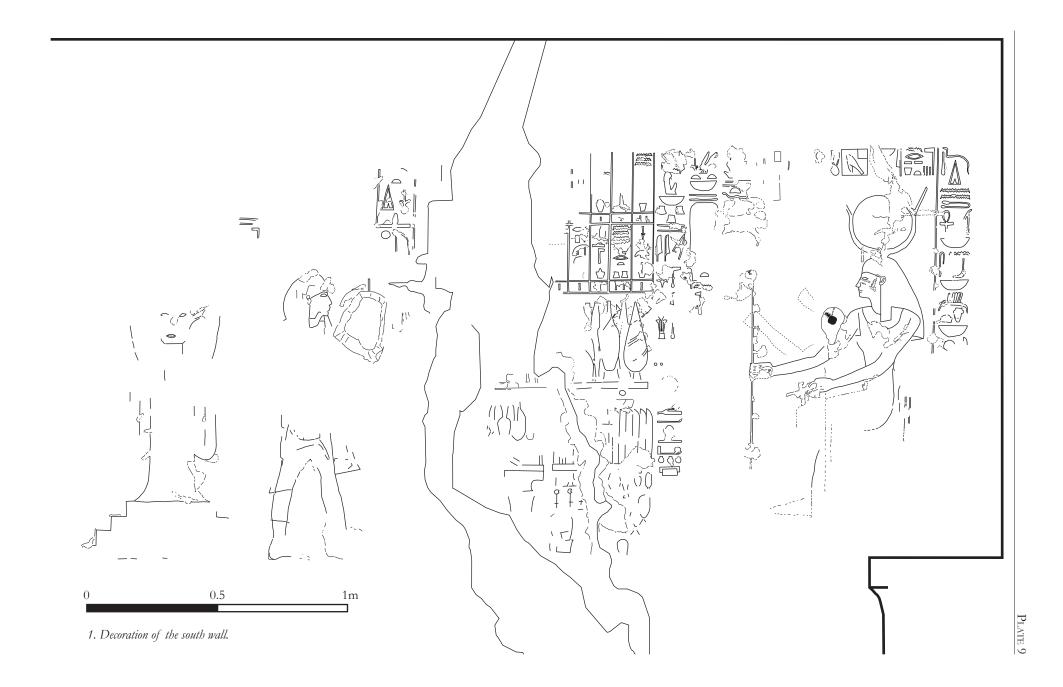
4. Room 2, main niche, north side.

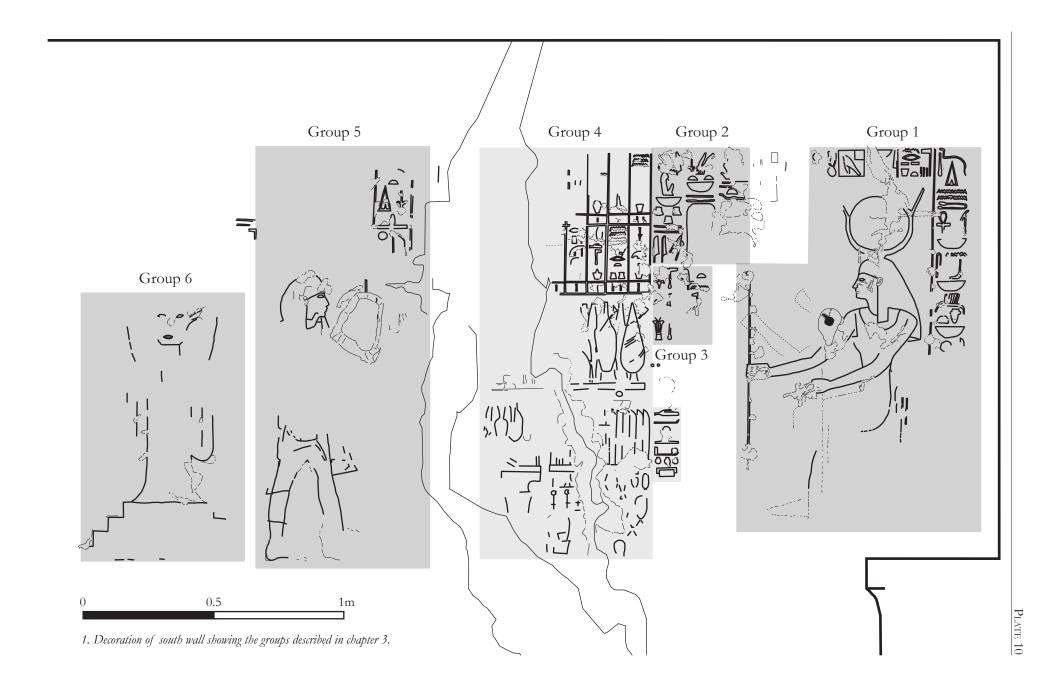


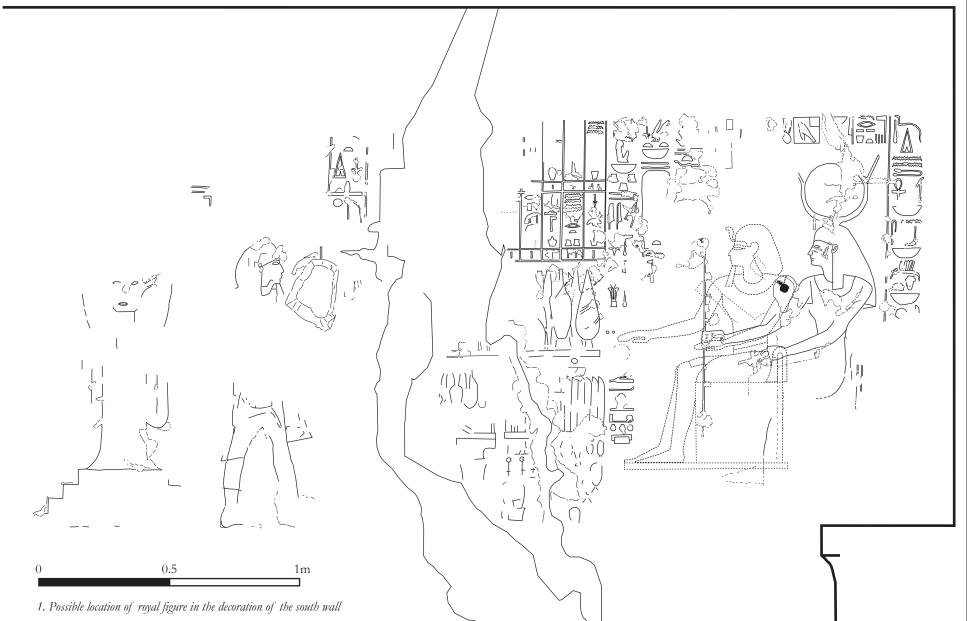
1. Line drawing of the south wall of Room2.



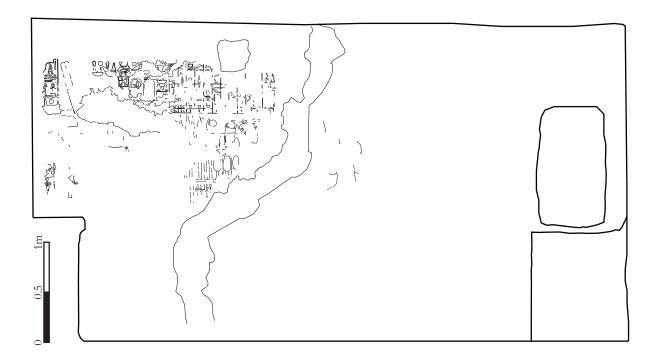
2. Photogrammetric image of the south wall of Room 2.







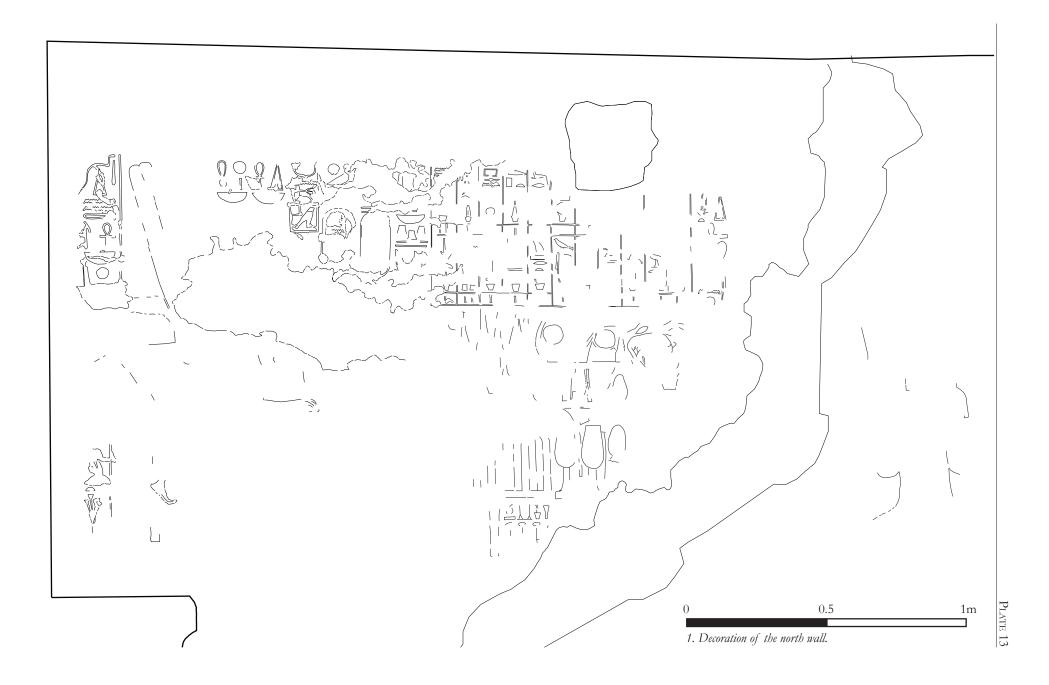






1. Line drawing of the north wall of Room2.



2. Photogrammetric image of the north wall of Room 2.







2. Photogrammetric image of the west wall of Room2.



—— Tracing of outlines of figures
Features revealed by post processing

1. Decoration of the west wall.


			○ No.4/3	No.5
No.1	No.3	₩ No.4 1/2	P No.6	••••• ••••• ••••• No.6/1
C C C C C C C C C C C C C C C C C C C	No.9	No.10	No.11	No.12
0 1 1 1 1 1 1 1 1 1 1 1 1 1	No.14	No.15	<u>ð</u> ∐∂ ∰ No.17	No.18
No.19				




1. General view of west end of the south wall.



^{2.} Erased cartouches on south wall.



1. Surface showing marks of erasure in front of the face of Hathor on south wall.



2. Part of Hathor's speech showing the Sg.2 feminine pronoun on south wall.



1. Destruction of Amun's name and erased cartouche on south wall.



2. Royal names and the damaged epithet mr.t=f on south wall.



1. General view of west wall, left panel.



2. Details of hieroglyphs on west wall.




1. General view of west end of north wall.



2. Visible traces of a slanted crown on north wall.



3. Part of divine speech on north wall.



1. Inscription showing the name of Hathor on north wall.



2. Detail of inscription on north wall.



3. Destroyed name of Amun on north wall.



1. Plaster fill of natural crack in north wall.



2. Layers of plaster on ceiling on the east end.



1. Yellow coloured plaster on north wall.



2. Surface of south wall.



3. Sooth and wasp nests on ceiling.



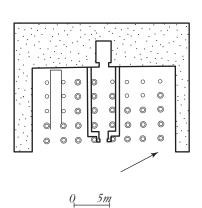
1. Floor of passage.



2. Profile of rubble with visible piece of plaster at its bottom.

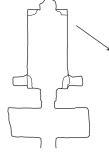


3. Modern intrusion in front of main niche.



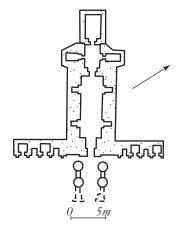
1. Temple of Mentuhotep II in Deir el Bahari



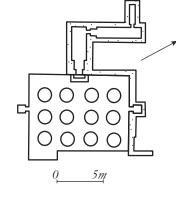


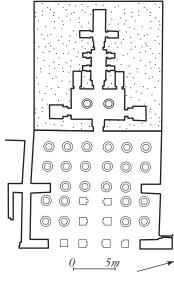
0<u>2m</u>

3. Gebelein speos Hatshepsut

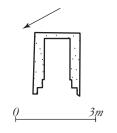








6. DeB - Hathor Chapel Hatshepsut

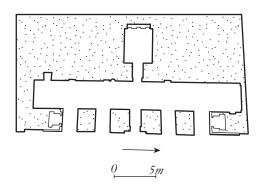


7. Wadi Batn el Baqara small chapel Hatshepsut

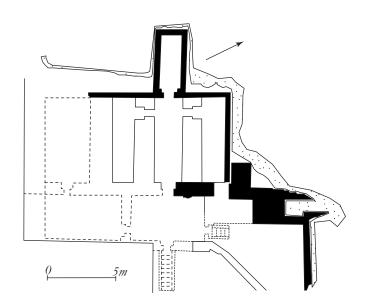
5. DeB - Anubis Chapel Hatshepsut

8. Speos Artemidos

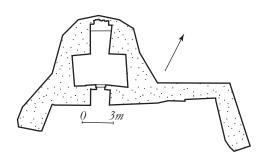
Hatshepsut and Sethi I



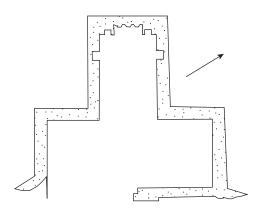
9. Gebel Silsile Hatshepsut and Horemheb



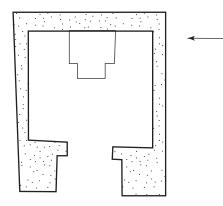




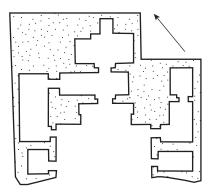
2. Ellasiya Thotmes III



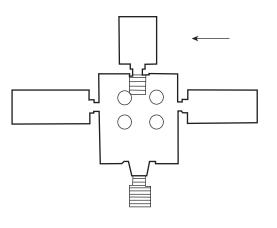
3. Gebel Docha Thotmes III



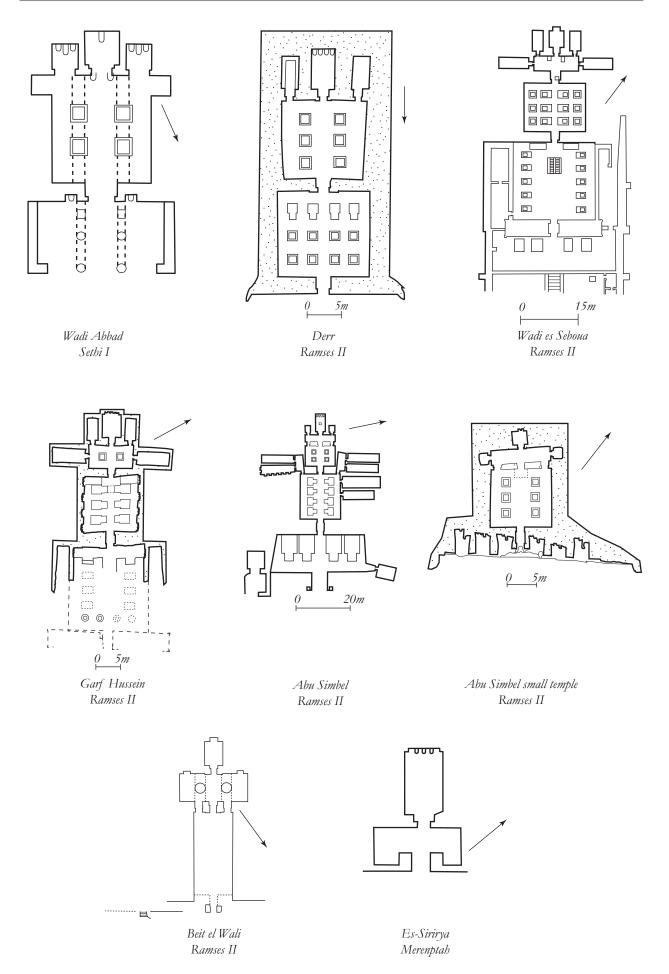
5. Gebel es Shems - niche of Paser Reign of Ay

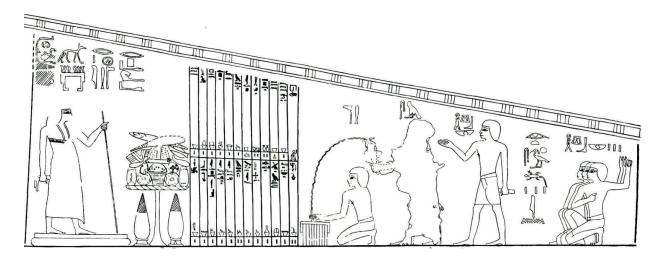


4. Akhmim Ay?



6. Abu Ouda Horemheb






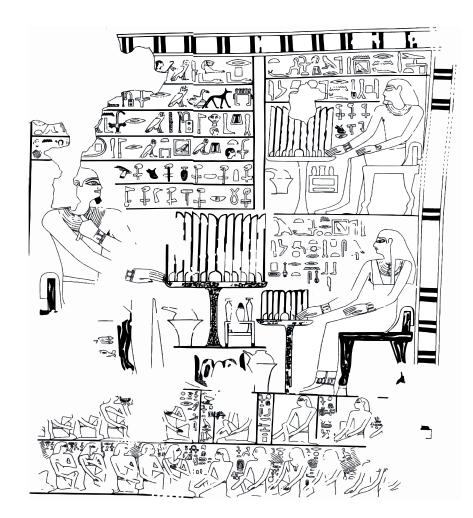
1. Type C list in the Opening of Mouth Ritual in the tomb of Rekhmire, TT 100.



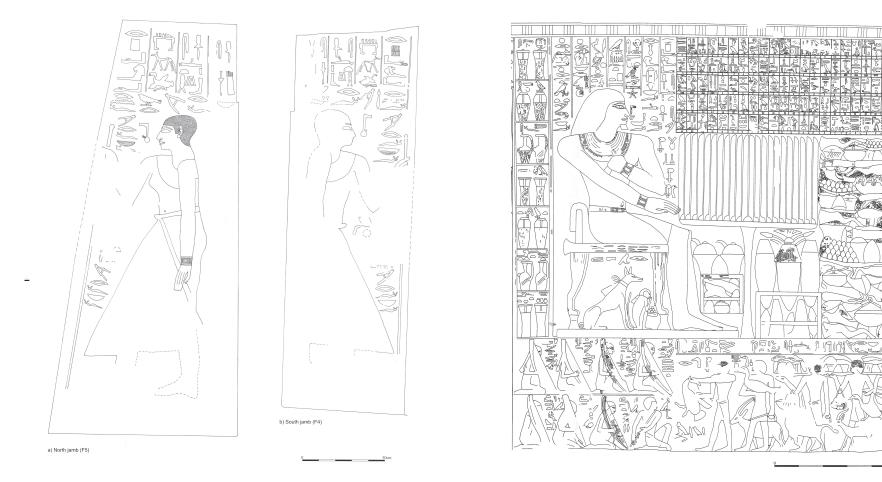
2. Type C list and offering scene in the tomb of Puiemre, TT 39.



1. bd sign in tomb chapel D of Meir 1.

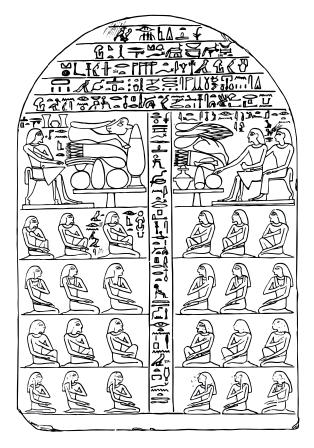


2. bd sign in tomb chapel D of Meir 1.

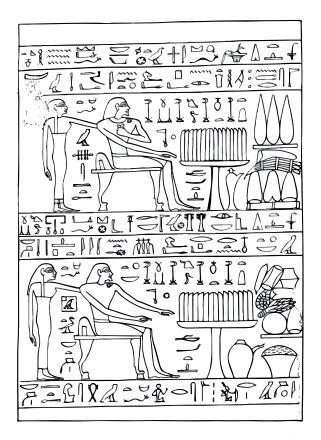


1. bd sign in the mastaba of Merefnebef 1.

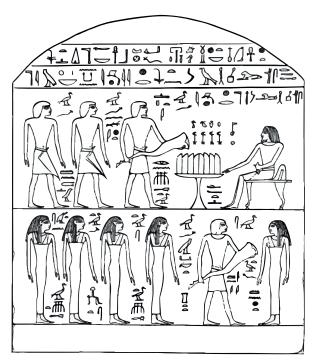
2. bd sign in the mastaba of Merefnebef 2.




1. bd sign on stela HTBM III, pl.11.



2. bd sign on stela HTBM III, pl.36.



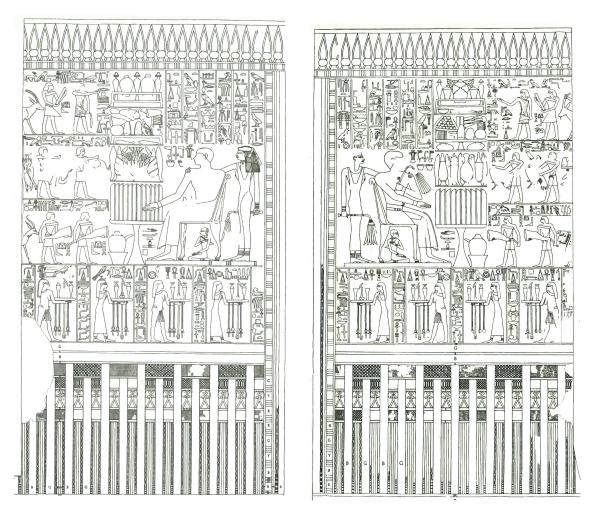
3. bd sign on stela HTBM III, pl.37.



1. Scene from the tomb of Djehutyhotep in Bersheh.



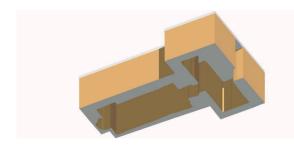
1. Natrons in an offering scene.



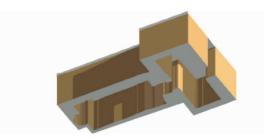
2. Natrons in an offering scene on sidewalls of the statue recess in the tomb of Ukhhotep in Meir.



1. The access of sunlight on the north-western corner of Room 1.



2. 3D Model of speos showing the access of sunlight on the north-western corner of Room 1.



3. 3D model of speos showing access of sunlight into Room 2.



4. Photo of valley on the other side of the Nile opposite the speos.









POLISH CENTRE OF MEDITERRANEAN ARCHAEOLOGY UNIVERSITY OF WARSAW

